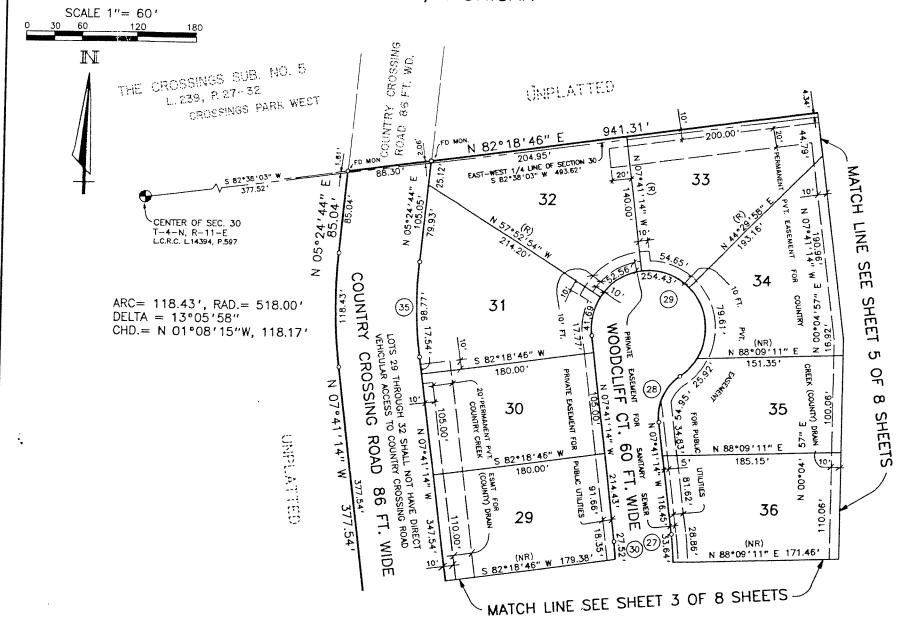


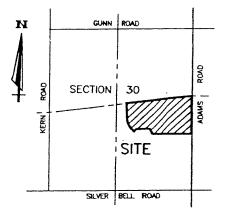
A PART OF THE NE. & SE. 1/4 OF SEC. 30, T-4-N, R-11-E, OAKLAND TOWNSHIP, OAKLAND COUNTY, MICHIGAN



#### CURVE DATA

CURVE	ARC	RADIUS	CENTRAL ANGLE	CHORD	CHORD BEARING
27	33.641	330.001	05* 50' 25"	33.62'	N 04" 46' 01" W
28	54.951	50.001	62° 57′ 52"	52.22'	N 23" 47' 42" E
29	254.431	60.001	242* 57' 52"	102.341	N 66° 12' 18" W
<b>3</b> 0	27.52'	270.001	05* 50' 25"	27.51'	N 04" 46' 01" W
35	98.77	432.001	13° 05′ 58″	98.55'	N 01° 08' 15" W

## LIBER 242 PAGE 16 SHEET 4 OF 8 SHELLS



LOCATION MAP

SCALE 1"= 2000"

### LEGEND

- 1. ALL DIMENSIONS ARE GIVEN IN FEET. 2. CURVILINEAR MEASUREMENTS ARE ARC DISTANCES.
  3. CONCRETE MONUMENTS HAVE BEEN PLACED AT ALL POINTS MARKED "O".
- 4. CONCRETE MONUMENTS ARE STEEL BARS ONE—HALF (1/2) INCH IN DIAMETER AND THIRTY SIX (36) INCHES IN LENGTH, ENCASED IN A CONCRETE CYLINDER FOUR (4) INCHES IN DIAMETER, AND THIRTY SIX (36) INCHES IN LENGTH.
- IN LENGTH.

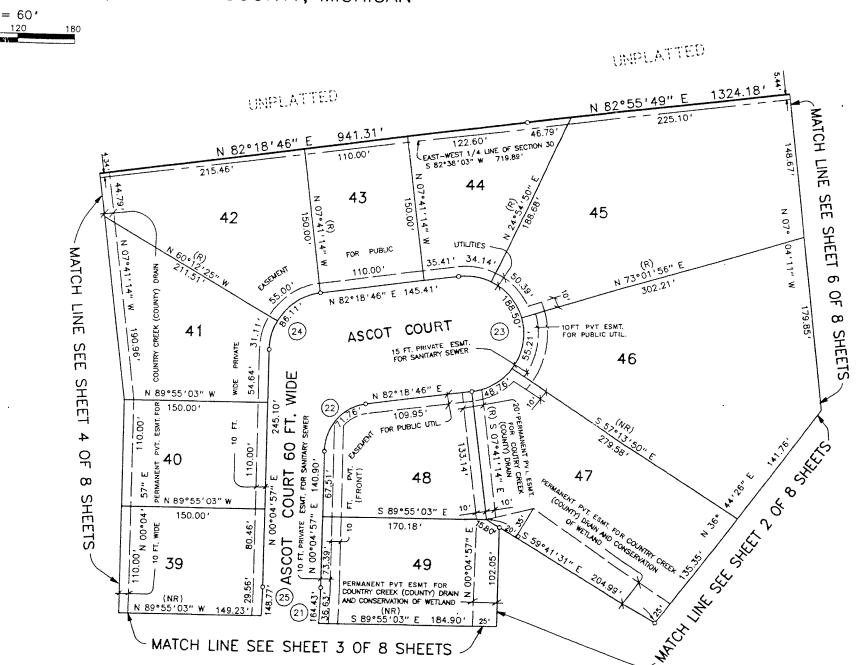
  5. LOT CORNERS HAVE BEEN MARKED
  WITH STEEL BARS ONE—HALF (1/2) INCH
  IN DIAMETER, AND EIGHTEEN (18)
  INCHES IN LENGTH.
- (R)=RADIAL LINE, (NR)=NON RADIAL LINE.
  L. INDICATES A RIGHT ANGLE.
  THE BEARINGS FOR THIS SUBDIMISION
  ARE BASED UPON AN OBSERVATION OF
- POLARIS DATED DECEMBER 8, 1988.

  USE OF THE WORD "PRIVATE" DOES NOT LIMIT IN ANY WAY THE SCOPE OF THE EASEMENT GRANTED TO THE NAME COUNTY DRAINAGE DISTRICT.



Giffels-Webster Engineers Inc. ENGINEERS - SURVEYORS - PLANNERS 2671 BOND STREET ROCHESTER HILLS MICHIGAN (810) 852-3100

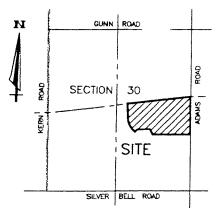
A PART OF THE NE. & SE. 1/4 OF SEC. 30, T-4-N, R-11-E, OAKLAND TOWNSHIP, OAKLAND COUNTY, MICHIGAN



## CURVE DATA

CURVE	ARC	RADIUS	CENTRAL ANGLE	CHORD	CHORD BEARING
21	164.431	630.001	14° 57′ 14″	163.96	N 07° 33' 34" E
22	71.76'	50.001	82° 13' 49"	65.76	N 41° 11' 51" E
23	188.501	60.00'	180* 00' 00"	120.001	N 07° 41′ 14″ W
24	<b>8</b> 6.111	60.001	82* 13' 49"	78.91'	N 41° 11′ 51″ F
25	148.771	570.001	14* 57′ 14″	148.341	N 07* 33' 34" E

LIBER 242 PAGE SHEET 5 OF 8 SH



LOCATION MAP SCALE 1"= 2000"

### LEGEND

- ALL DIMENSIONS ARE GIVEN IN FEET. CURVILINEAR MEASUREMENTS ARE ARC DISTANCES.
- JISTANCES.

  3. CONCRETE MONUMENTS HAVE BEEN PLACED AT ALL POINTS MARKED "0".

  4. CONCRETE MONUMENTS ARE STEEL BARS ONE—HALF (1/2) INCH IN DIAMETER AND THIRTY SIX (36) INCHES IN LENGTH, ENCASED IN A CONCRETE CYLINDER FOUR (4) INCHES IN DIAMETER, AND THIRTY SIX (36) INCHES
- 5. LOT CORNERS HAVE BEEN MARKED WITH STEEL BARS ONE—HALF (1/2) INCH IN DIAMETER, AND EIGHTEEN (18)
- IN DAMETER, AND EIGHTEEN (18)
  INCHES IN LENGTH.

  6. (R)=RADIAL LINE, (NR)=NON RADIAL LINE.

  7. LINDICATES A RIGHT ANGLE.

  9. THE BEARINGS FOR THIS SUBDIVISION
- ARE BASED UPON AN OBSERVATION OF POLARIS DATED DECEMBER 8, 1988.

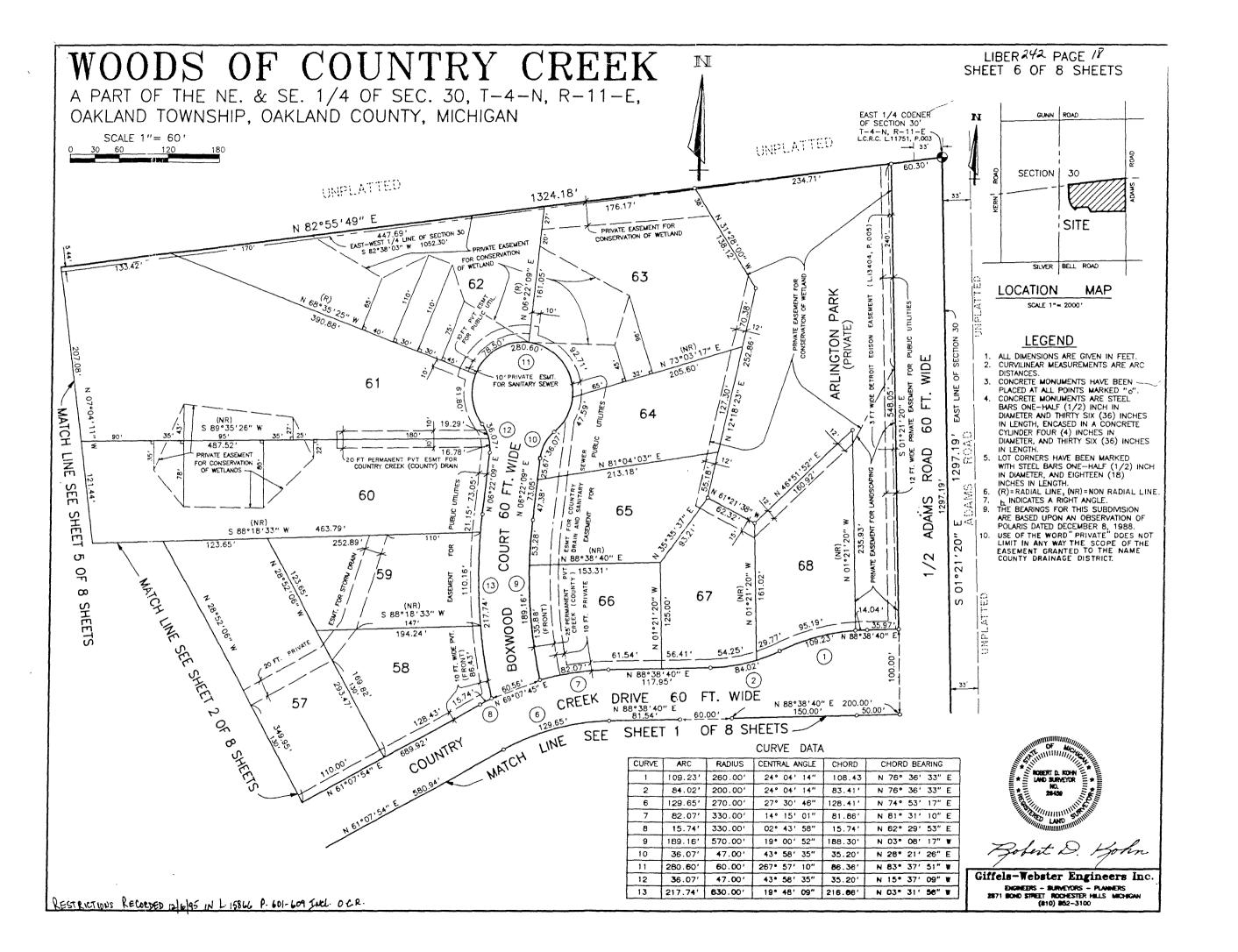
  10. USE OF THE WORD "PRIVATE" DOES NOT LIMIT IN ANY WAY THE SCOPE OF THE EASEMENT GRANTED TO THE NAME COUNTY DRAINAGE DISTRICT.



Giffels-Webster Engineers Inc. ENGINEERS - SURVEYORS - PLANNERS 2871 BOND STREET ROCHESTER HILLS MICHIGAN
(810) 852-3100

RESTRICTIONS RECORDED MICHS IN LISBUR P. 601-609 FULL OCR.

M



A PART OF THE NE. & SE. 1/4 OF SEC. 30, T-4-N, R-11-E, OAKLAND TOWNSHIP, OAKLAND COUNTY, MICHIGAN

#### SURVEYOR'S CERTIFICATE

I, ROBERT D. LOHN, SURVEYOR, CERTIFY: THAT I HAVE SURVEYED, DIVIDED AND MAPPED THE LAND SHOWN ON THIS PLAT DESCRIBED AS FOLLOWS: "WOODS OF COUNTRY CREEK" A PART OF THE MORTHEAST AND SOUTHEAST 1/4 OF SECTION 30, T-4-N, R-11-E, CARLAND TOWNSHIP, CARLAND COUNTY, MICHIGAN; BEING MORE PARTICULARLY DESCRIBED AS: COMMENCING AT THE SOUTHEAST CORNER OF SECTION 30; THENCE N. 01° 21' 20' W., 1925.38 FEET ALONG THE EAST LINE OF SAID SECTION 30 (ADAMS ROAD) TO THE POINT OF BEGINNING; THENCE THE POLLOWING FOUR COURSES ALONG THE MORTHERLY LINE OF "THE VILLAGE OF COUNTRY CREEK\*, CAKLAND COUNTY CONDOMINIUM PLAN NO. 838; (1) S. 88° 09' 11" W., 1301.00 FEET, AND (2) N. 37° 54' 29" 141.74 FERT, AND (3) S. 88° 09' 11' W., 494.00 FERT, AND (4) S. 45° 03' 34' W., 86.00 FERT; THENCE ALONG A NON-TANGENT CURVE TO THE LEFT 32.59 FEET, SAID CURVE HAVING A RADIUS OF 414.00 FEET, CENTRAL ANGLE OF 04° 30' 36" AND LONG CHORD BEARING OF N. 47° 11' 44" W., 32.58 FEET; THENCE N. 49° 27' 02" W., 100.00 FEET; THENCE ALONG A CURVE TO THE RIGHT 408.19 FEET, SAID CURVE HAVING A RADIUS OF 560.00 FEET, CENTRAL ANGLE OF 41° 45' 48" AND LONG CHORD BEARING OF N. 28° 34' 08° W., 399.21 FEET; THENCE N. 07° 41' 14° W., 377.54 FEET; THENCE ALONG A CURVE TO THE RIGHT 118.43 FEET., SAID CURVE HAVING A RADIUS OF 518.00 FEET, CENTRAL ANGLE OF 13° 05' 58" AND LONG CHORD BRARING OF N. 01° 08' 15" W., 118.17 FEET; THENCE N. 05° 24' 44" E., 85.04 FEET; THENCE N. 82° 18' 46" E., 941.31 FEET, THENCE N. 82° 55' 49" E., 1324.18 FEET TO THE EAST 1/4 CORNER OF SAID SECTION 30; THENCE S. 01° 21' 20° E., 1297.19 FRET ALONG THE EAST LINE OF SECTION 30 (ADAMS ROAD) TO THE POINT OF BEGINNING AND CONTAINING 58.36 ACRES AND COMPRISING OF 68 LOTS NUMBERED 1 THROUGH 68 INCLUSIVE, AND FIVE PRIVATE PARKS.

THAT I HAVE MADE SUCH SURVEY. LAND DIVISION AND PLAT BY THE

THAT SUCH PLAT IS A CORRECT REPRESENTATION OF ALL THE EXTERIOR BOUNDARIES OF THE LAND SURVEYED AND THE SUBDIVISION OF IT.

THAT THE REQUIRED MONUMENTS AND LOT MARKERS HAVE BEEN LOCATED IN THE GROUND OR THAT SURETY HAS BEEN DEPOSITED WITH THE MUNICIPALITY, AS REQUIRED BY SECTION 125 OF THE ACT.

THAT THE ACCURACY OF SURVEY IS WITHIN THE LIMITS REQUIRED BY

THAT THE BEARING SHOWN ON THE PLAT ARE EXPRESSES AS REQUIRED BY SECTION 126 (3) OF THE ACT AND EXPLAINED IN THE LEGEND.

GIFFELS-WEBSTER ENGINEERS, INC. 2871 BOND STREET ROCHESTER HILLS, MICHIGAN 48309-3515

DATE MARCH 1, 1995



#### PROPRIETOR'S CERTIFICATE

BAGLE CREEK MASTER LIMITED PARTNERSHIP DULY ORGANIZED AND EXISTING UNDER THE LAWS OF THE STATE OF MICHIGAN, BY EAGLE CREEK DEVELOPMENT LIMITED PARTNERSHIP, GENERAL PARTNER AS PROPRIETOR
HAS CAUSED THE LAND TO BE SURVEYED, DIVIDED, MAPPED AND DEDICATED
AS REPRESENTED ON THIS PLAT AND THAT THE STREETS ARE FOR THE USE OF THE PUBLIC; THAT THE PUBLIC UTILITY RASEMENTS ARE PRIVATE EASEMENTS AND THAT ALL OTHER EASEMENTS ARE FOR THE USES SHOWN ON PARK, HUNTER PARK AND RICHMONT PARK ARE PRIVATE PARKS FOR THE USE OF THE LOT OWNERS OF THIS SUBDIVISION AND OTHER SUBDIVISIONS WHERE TITLE IS TRACEABLE TO THIS PROPRIETOR; AND THAT LOTS 27 THROUGH 32 SHALL NOT HAVE DIRECT VEHICULAR ACCESS TO COUNTRY

WITNESSES:

Jina M. Mulholland

VICE PRESIDENT

B-K ADAMS SILVERBELL ASSOCIATES, INC. 30100 TELEGRAPH ROAD, SUITE 366 BINGHAM PARMS, MICHIGAN 48025 GENERAL PARTNER OF:

SILVERBELL ADAMS ASSOCIATES LIMITED PARTNERSHIP 30100 TELEGRAPH ROAD, SUITE 366 BINGHAM PARMS, MICHIGAN 48025 FILE L15-420 H-6-90 GENERAL PARTNER OF:

EAGLE CREEK DEVELOPMENT LIMITED PARTNERSHIP 30100 TELEGRAPH ROAD, SUITE 366 BINGHAM FARMS, MICHIGAN 48025 FILE L15-439 H-28-90 GENERAL PARTNER OF:

RAGLE CREEK MASTER LIMITED PARTMERSHIP 30100 TELEGRAPH ROAD, SUITE 366 BINGHAM FARMS, MICHIGAN 48025 FILE L15-473 12-7-90

#### ACKNOWLEDGMENT:

STATE OF MICHIGAN)

COUNTY OF MACOMB)

PERSONALLY CAME BEFORE ME THIS 14th DAY OF Harch
LAURENCE R. GOSS, VICE PRESIDENT OF B-K ADAMS SILVERBELL ASSOCIATES, INC., GENERAL PARTNER OF SILVERBELL ADAMS ASSOCIATES
LIMITED PARTNERSHIP, GENERAL PARTNER OF EAGLE CREEK DEVELOPMENT
LIMITED PARTNERSHIP, GENERAL PARTNER OF EAGLE CREEK MASTER
LIMITED PARTNERSHIP, TO ME KNOWN TO BE THE PERSON WHO EXECUTED THE FOREGOING INSTRUMENT, AND TO ME KNOWN TO BE SUCH PARTNER, AND ACKNOWLEDGED THAT HE EXECUTED THE FOREGOING INSTRUMENT AS SUCH PARTNER AS THE PREE ACT AND DEED OF SAID LIMITED PARTNERSHIP.

MY COMMISSION EXPIRES: 10-11-97

NOTARY PUBLIC MACOMB COUNTY, MICHIGAN ACTING IN OAKLAND COUNTY,

LIBER 242 PAGE 1" SHEET 7 OF 8 SHEETS

#### PROPRIETOR'S CERTIFICATE:

FIRST OF AMERICA BANK, A MATIONAL BANKING ASSOCIATION, DULY ORGANIZED AND EXISTING UNDER THE LAWS OF THE STATE OF MICHIGAN BY MARIANNE VANUULFEN, VICE PERSIDENT, HAS CAUSED THE LAND EMBRACED IN THIS PLAT TO BE SURVEYED, DIVIDED, MAPPED AND DEDICATED AS REPRESENTED ON THIS PLAT AND THAT THE STREETS ARE FOR THE USE OF THE PUBLIC, THAT THE PUBLIC UTILITY EASIMENTS ARE PRIVATE EASEMENTS AND THAT ALL OTHER EASEMENTS ARE FOR THE USES SHOWN ON THE PLAT, THAT ARLINGTON PARK, COUNTRY CROSSING PARK, FOXWOOD PARK, HUNTER PARK AND RICHMONT PARK ARE PRIVATE PARKS FOR THE USE OF THE LOT OWNERS OF THIS SUBDIVISION AND OTHER SUBDIVISIONS WHERE TITLE IS TRACEABLE TO THIS PROPRIETOR, AND THAT LOTS 27 THROUGH 32 SHALL NOT HAVE DIRECT VEHICULAR ACCESS TO COUNTRY

FIRST OF AMERICA BANK, N.A. 39209 WEST SIX MILE ROAD, SUITE 200 LIVONIA, MICHIGAN 48154

ACKNOWLEDGEMENT:

STATE OF MICHIGAN)

COUNTY OF OAKLAND)

PERSONALLY CAME BEFORE ME THIS DAY OF MATCH.

1995, MARIANNE VANWULFEN, VICE PRESIDENT OF THE ABOVE NAMED BANK TO ME KNOWN TO BE THE PERSON WHO EXECUTED THE FOREGOING INSTRUMENT AND TO ME KNOWN TO BE SUCH VICE PRESIDENT OF SAID BANK, AND ACKNOWLEDGED THAT SHE EXECUTED THE POREGOING INSTRUMENT AS SUCE OFFICER AS HER FREE ACT AND DEED OF SAID BANK BY ITS

MY COMMISSION EXPIRES: 10/11/97 Subace M. Hollins
BARBARA M. HOLLINS, NOTARY PUBLIC MACOMB COUNTY, MICHIGAN ACTING IN OAKLAND COUNTY, MICHIGAN

> Giffels-Webster Engineers Inc. ENGNEERS - BURVEYORS - PLANNERS 2871 8010 STREET SOCHESTER HILLS ANCHON (810) 852-3100

LIBER 242 PAGE 20 SHEET 8 OF 8 SHEETS

A PART OF THE NE. & SE. 1/4 OF SEC. 30, T-4-N, R-11-E, OAKLAND TOWNSHIP, OAKLAND COUNTY, MICHIGAN

#### COUNTY TREASURER'S CERTIFICATE:

THE RECORDS IN MY OFFICE SHOW NO UNPAID TAXES OR SPECIAL ASSESSMENTS FOR THE FIVE YEARS PRECEDING MARCH 17 1995 INVOLVING THE LANDS INCLUDED IN THIS PLAT.

CALLAND COUNTY TREASURER

#### COUNTY ROAD COMMISSION CERTIFICATE:

APPROVED ON MAY 10, 1995 AS COMPLYING WITH SECTION 183, OF ACT 288, P.A. 1967, AND THE APPLICABLE PUBLISHED RULES AND REGULATIONS OF THE BOARD OF ROAD COMMISSIONERS OF THE COUNTY

Rudy D. Lozano

Richard V. Vogl

John E. Oisen

#### COUNTY DRAIN COMMISSIONER'S CERTIFICATE:

APPROVED ON MARCH 17, 1995 AS COMPLYING WITH SECTION 192, OF ACT 288, P.A. 1967, AND THE APPLICABLE RILES AND REGULATIONS PUBLISHED BY MY OFFICE IN THE COUNTY OF OAKLAND.

OAKLAND COUNTY DRAIN COMMISSIONER

#### CERTIFICATE OF MUNICIPAL APPROVAL:

I CERTIFY THAT THIS PLAT WAS ADPROVED BY THE TOWNSHIP BOARD OF DAKLAND AT A MEETING HELD ON 13, 1955, AND WAS REVIEWED AND FOUND TO BE IN COMPLIANCE WITH ACT 288, P.A. 1967, ALSO ADEQUATE SURETY HAS BEEN DEPOSITED WITH THE CLERK FOR THE PLACING OF MONUMENTS AND LOT MARKERS WITHIN A REASONABLE LENGTH OF TIME, NOT TO EXCRED ONE YEAR FROM THE ABOVE DATE, AND THAT SURETY HAS BEEN POSTED TO INSURE THE INSTALLATION OF PUBLIC SEWER AND PUBLIC WATER SERVICES.

#### COUNTY PLAT BOARD CERTIFICATE:

THIS PLAT HAS BEEN REVIEWED AND IS APPROVED BY THE OAKLAND COUNTY PLAT BOARD ON OCTOSE 24,1995, AS BEING IN COMPLIANCE WITH ALL OF THE PROVISIONS OF ACT 288, P.A. 1967; AND THE PLAT BOARD'S APPLICABLE RULES AND REGULATIONS.

LARRY P/CRAKE
CHAIRMAN OF THE BOARD OF

THOMAS M. SMITH, L.L.S.
COUNTY PLAT PROTEIN

C. HUGH DOHANY
COUNTY TREASURER

LYNN D. ALLEN, COUNTY REGISTER OF DEEDS

RECORDING CERTIFICATE:

STATE OF MICHIGAN

OAKLAND COUNTY

THIS PLAT WAS RECEIVED FOR RECORD ON THE LAT DAY OF DECEMBER, 1995, AT 4:21 PM., AND RECORDED IN LIBER 242 OF PLATS, ON PAGES 15.14.5.14.14.420

Syan D. Allen LYNN D. ALLEN, COUNTY CLERK REGISTER OF DEEDS By: Sugarne R. Payne Sugarne R. PANNE



Giffels-Webster Engineers Inc. DIGNEERS - BURNEYORS - PLANNERS 3671 BOND STREET ROCHESTER HILLS MICHONN 4010) 852-3100